West Seattle Transportation Coalition Meeting

January 28, 2021 Sara Zora, Trevor Partap



Agenda

- Traffic update
- Reconnect West Seattle
- West Marginal Way
- Low bridge automated photo enforcement
- WSDOT work on First Avenue South Bridge



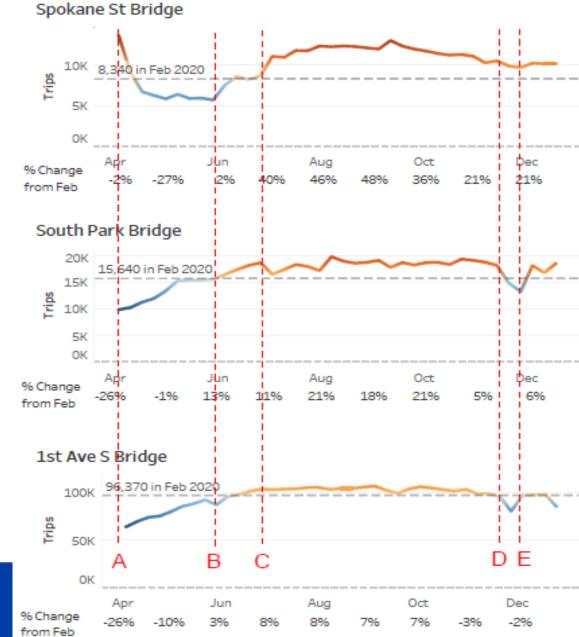
Traffic data

- Bridges and detour routes are monitored for changes in travel patterns
- Impacts on traffic volumes to/from West Seattle:
 - A) Start of SPD enforcement of low bridge use
 - B) Eased initial COVID restrictions
 - C) Low bridge opened to all traffic in overnight hours
 - D) New COVID restrictions
 - E) End of Thanksgiving holiday
 - * Horizontal dashed grey line: Feb 2020 baseline traffic
- You can find this data and charts here: <u>https://public.tableau.com/profile/city.of.seattle.transpor</u> <u>tation#!/vizhome/wsb-dashboard/Main</u>

3

Department of Transportation

Duwamish Crossings Average weekday traffic. Feb 2020 baseline.



Traffic data

- Transit and bicycling volumes
 - Maximum Metro passengers/bus is 12-18, depending on bus size
 - Trends generally match expectations for both transit and bicycling
 - Poor air quality in mid-September likely affected bike ridership
- SDOT and King County Metro will monitor travel patterns and ridership trends as COVID restrictions change
- You can find this data and charts here: <u>https://public.tableau.com/profile/city.of.seattle.transpo</u> <u>rtation#!/vizhome/wsb-dashboard/Main</u>

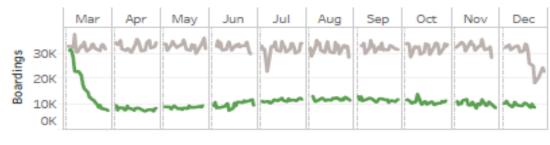
Transit and Biking

ar 2020 2019

Average weekday traffic. Year over Year baseline.

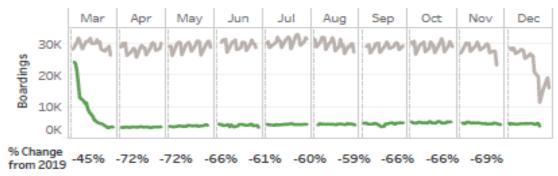
West Seattle Transit Routes - Boardings

C Line, 21, 21X, 37, 50, 55, 56, 57, 116X, 118X, 119X, 120, and 125.

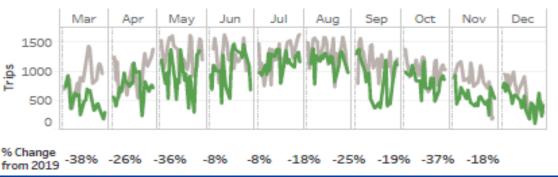


% Change -46% -73% -72% -66% -61% -60% -59% -64% -65% -69% from 2019

Water Taxi Boardings



Spokane St Bike Counter



Department of Transportation

2020 RWS Implementation Plan accomplishments

Completed **22 Reconnect West Seattle 2020 projects** and **190 traffic mobility improvements** since the bridge was closed.

- Goal #1: Address increased traffic volumes and other impacts to neighborhoods along detour routing completed 25 projects
- Goal #2: Reimagine West Seattle transportation through mode share shifts and travel pattern changes **completed 19 projects**
- Goal #3: Understand community concerns and obtain feedback on projects, services, and facilities needed for West Seattle travelers to shift to non-car modes completed 5 of 13 planned projects







2020 RWS Implementation Plan accomplishments

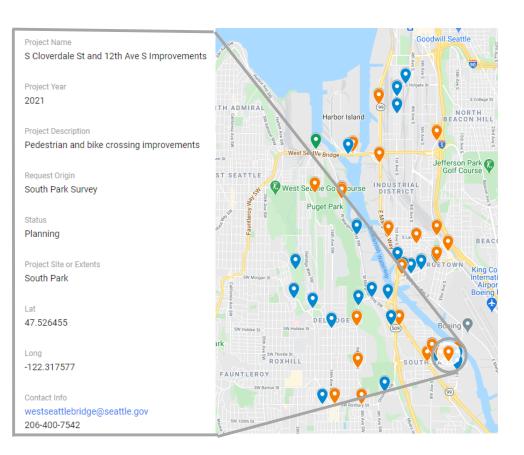
- Goal #4: Develop a comprehensive implementation plan that incorporates community feedback to ensure travelers reach their desired destinations completed 34 projects
- Goal #5: Regularly communicate with community members in the coming months and years as traveler patterns change to address transportation needs attended 35 community meetings and held 8 neighborhood walks and 2 corridor walks



What's next - 2021 projects

Reconnect West Seattle 2021 – 33 projects

- Home Zone project design and delivery
- Neighborhood ballot projects
- Traffic mitigation projects and detour route assessments
 - Radar feedback signs 8 new
 - Pavement improvements
- Transit spot improvements **5 projects**
- Continue to collect input from community in early 2021 for project ideas to construct in 2022




Follow the projects on our clickable map.



Mobility Action Plan goal

Mode share targets are within our reach

- Drive alone trips will decrease to 36% mode share after social distancing (2021 Goal: 35%)
- Work from home will represent a 23% mode share (2021 Goal: 20%) indicating that people want to continue remote work in some capacity after social distancing
- Buses see the most significant mode share decrease (from 17% in pre-social distancing to 11% after social distancing); compare to 2021 Goal: 25%
- Increased interest in carpool, vanpool, employer shuttles after social distancing
- Bike and water taxi mode shares show increase to 6% each, but shy of the 10% mode share goal for 2021





Mobility Action Plan update

Now (COVID restrictions)

- KC Metro Vanpool promotions and subsidy
- KC Metro March 2021 transit service hour adds on routes 50, 60, and 128 to address crowding with COVID bus capacity constraints
- Monthly meetings with Employer Resource Group
- Travel options website

(https://www.seattle.gov/transportation/projects-and-programs/programs/west-seattle-duwamish-valley-travel-options)

Next (COVID recovery)

- Additional transit service hour planning through STBD, including water taxi feeder service
- Travel options portal with micromobility, transit, and vanpool subsidies
- Freight demand management strategies from UW partnership



West Marginal Way

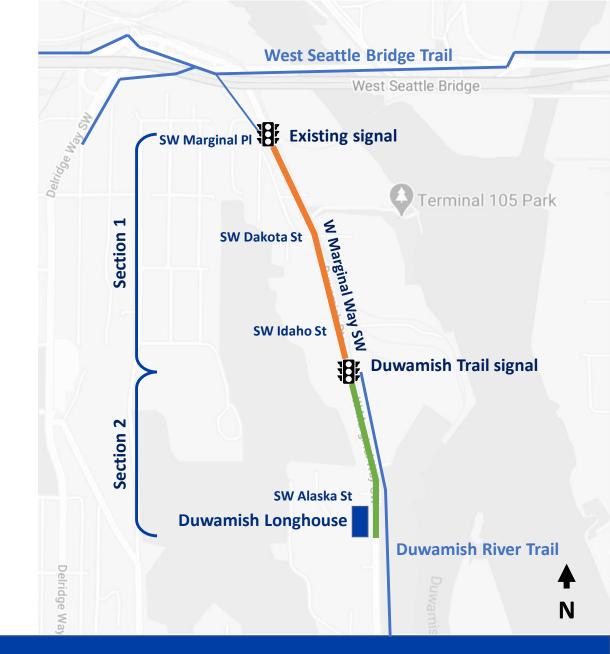
- Context
- 2021 construction projects
- Proposed designs for the southbound curb lane
- Public/stakeholder engagement and final decision timeline





Area of focus: SW Marginal Pl to SW Alaska St

- SDOT is proposing designs in Sections 1 and 2 for multimodal travel and safety
- Most design elements are within the southbound curb lane so the data presented will focus primarily on southbound movements
- No changes are proposed at this time for northbound movements and continue to work with adjacent businesses for freight mobility improvements





2021 Construction projects

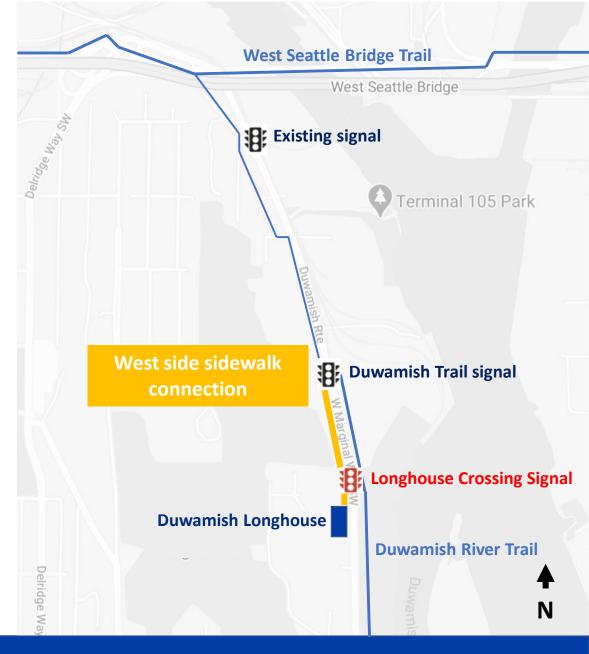
30



Department of Transportation

2021 construction

- Longhouse interim crossing signal 2021 installation
 - Permanent installation in 2022 and beyond pending BNSF coordination
- West side sidewalk connection Spring 2021 installation
 - Placed between trees and property line (replaces dirt path)



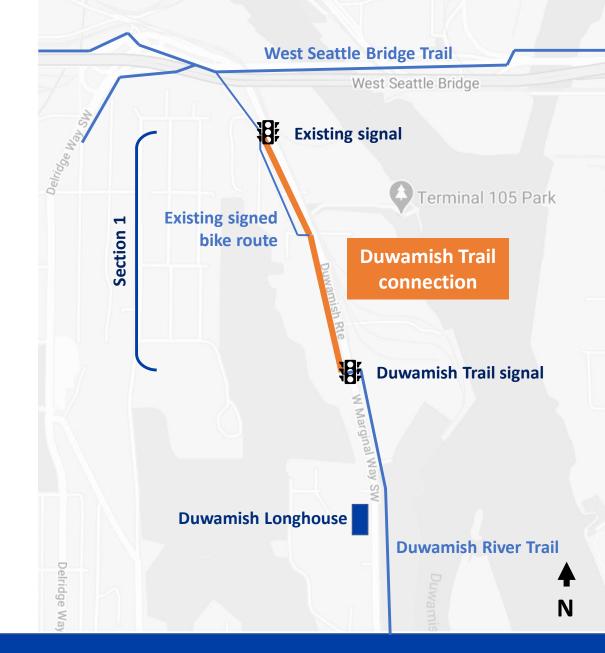


Proposed designs for southbound curb lane

Department of Transportation

Section 1: Duwamish Trail connection

- Option 1: No build option
 - Maintain existing conditions
- Option 2: Convert southbound curb lane into a two-way protected bike lane

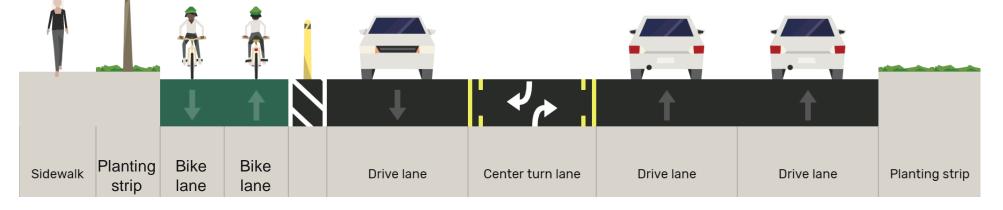




Option 2: Convert southbound curb lane into a two-way protected bike lane

Preferred alternative (B – Protected Bike Lane):

- Provides comfortable facility for people biking that provides adequate space for passing
- Improves driveway sight lines for people driving and biking
- Existing signed bike route has narrow section that does not allow people driving and people biking to pass each other
- 11-foot drive lanes





Department of Transportation

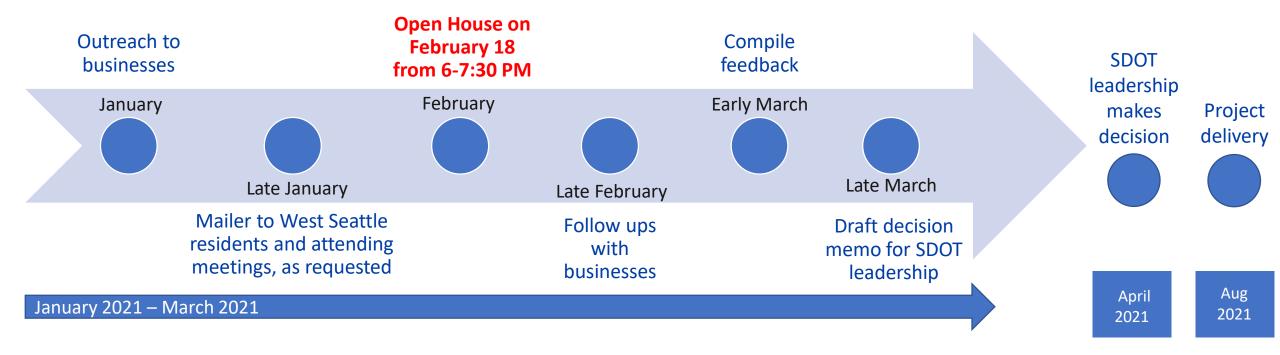
Section 2: Curb lane design options

- Option 1: Extend Duwamish Trail connection south to Longhouse crossing signal, maintain on-street parking in front of Longhouse
- Option 2: Extend existing on-street parking north to Duwamish Trail signal
- Option 3: Remove lane drop, remove on-street parking in front of Longhouse





Engagement and final decision timeline







Vision Zero Yard Signs

- Yard signs available
- Email request to westseattlebridge@seattle.gov
- Available in Spanish, Vietnamese, Somali, Khmer





Low bridge automated photo enforcement

- Began on January 11
- \$75 citation for each trip if not freight, transit, emergency, or authorized user
- Monitoring traffic data
- Next user group we're working on is on-call healthcare providers





Questions / Discussion

www.seattle.gov/transportation/WestSeattleBridge





